Case Studies	
Planning Proposal No.1(2015) - Deletion of Clause 4.3(2A) and 4.4B	

Contents

Introduction 3

Part 1 - Amalgamated Sites

Findings Conclusion	2	4 5
Case Studi		3
	Site A	6
	Site B	9
	Site C	11
	Site D	13
	Site E	15
	Site F	17
	Site G	21
	Site H	23
	Site I	25
	Site J	28
	Site K	31
	Site L	34
	Site M	36
	Site N	39
	Site O	41

Part 2 - Sites Over 2000sqm

Findings		45
Conclusion	1	45
Case Studio	es	
	Site 1	46
	Site 2	48
	Site 3	50
	Site 4	52
	Site 5	54
	Site 6	56
	Site 7	58
	Site 8	60
	Site 9	62
	Site 10	64
	Site 11	66

Introduction

The following documents a number of case studies concerning two groups of sites. The first are those which are currently able to amalgamate and subsequently achieve the bonus provisions as per Clause 4.3(2A) and 4.4B of the Botany Bay LEP 2013. The second are those which are over 2000sqm and do not currently have a Development Application or Approval (within the last 5 years), and hence can achieve the bonus provisions as per Clause 4.3(2A) and 4.4B of the Botany Bay LEP 2013.

These Case Studies should be read in conjunction with the following maps;

Map 1 - Zone R3 Part A	1:20 000 at A4
Map 2 - Zone R3 Part B	1:20 000 at A4
Map 3 - Zone R4	1:20 000 at A4
Map 4 - Zone R3 and R4 - All Sites Over 2000sqm	1:20 000 at A3

How to use each information sheet:

- The sites included in Part 1 of this study are only those shown in red on Map 4, i.e. those sites which would need to amalgamate to achieve 2000sqm.
- The sites included in Part 2 of this study are only those shown in blue on Map 4.
- Overall site information is listed at the top of each site.
- The discussion lists the advantages and disadvantages of each site in providing a
 development which builds to the maximum bonus provisions. As outlined in the Findings
 section below, many of the sites would be able to accommodate some development –
 however for the purposes of this paper the case of a development achieving the bonus
 height of 22m and the bonus FSR of 1.65:1 has been investigated.
- Each site has a list of environmental or planning affectations which influence the appropriateness of each site to support increased development.
- A shaded lot on the cadastre figure indicates a heritage item.
- In Part 1, below each cadastre figure is a site amalgamation key which details potential
 configurations of amalgamations for each site. The amalgamation outlined in a bold box
 indicates the configuration which consolidates the least number of dwellings or commercial/
 industrial premises to achieve the 2000sqm required for the bonus provisions.
- In Part 1, a list of Development Applications and Complying Development Certificates
 received by Council in the last 5 years is included, with the implication that if recent works
 have been carried out it is less likely that the tenant would be willing to sell or amalgamate
 that site.

Part 1

Sites to amalgamate to achieve 2000sqm

Findings

A number of the sites investigated are determined to be unsuitable for development which is built to the bonus provisions. A variety of factors have influenced this outcome including:

- the Botany/Randwick Industrial Area Land Use Safety Study (2001) and the Quantitative Risk Assessment Study (QRA) which limit the potential for increased residential development in Hillsdale;
- information regarding the likelihood of flooding in the area and the associated risks;
- urban design factors including desired future character, streetscape, site size and suitability, and traffic and access concerns; and
- the number of tenancies required for amalgamation and the likelihood of this acquisition.

Following the studies for each site, it was determined that there are 2 sites which offer suitable locations to maintain the bonus provisions within the LGA: Site F and Site O.

Site F

Site F is suitable as it is located close to the Botany Local Centre and frequent public transport. It has a dual frontage to Daphne Street and Ivy Street, which would provide opportunity to adequately deal with vehicle access to and from the site. The dual frontage would also disperse any increase in local traffic from the increased density, and hence lessen the impact on the surrounding neighbourhood.

The dual frontage and ideal aspect also provides a good opportunity to provide more residences on the site with increased solar access, natural ventilation, and local views. This would allow a well-designed residential building to provide a greater level of amenity to its residents than a number of the other study sites.

The locality also has a number of Residential Flat Buildings (RFB) either completed, currently under construction, or currently under assessment. As such the area is adequately dense, and the streetscape appropriate to accommodate the addition of a new RFB which utilises the bonus provisions.

However due to the dimensions of the site, it would be difficult to comply with the current controls of the Botany Bay DCP2013, which state that a RFB should be located to the rear of the site, with Multi-Unit Housing to the street frontages. A DA is currently being assessed at the adjacent site, for an RFB only. If this DA is approved, it would set a precedent for this site to be allowed to develop in the same manner, which would likely result in a more efficient and amenable design outcome.

Site O

Site O offers an appropriate location for a new RFB as it is ideally located at the beginning of the Botany Local Centre, and hence provides the opportunity to create a landmark gateway building for the area. Like Site F, the site has a dual frontage to Botany Road and Lord Street, and would enjoy the same benefits from this. As the two sites are currently owned by the same owner, acquisition could occur relatively simply.

The site currently houses St Matthews Anglican Church, which is of local heritage significance. Whilst the site may provide an ideal location for increased residential density, any redevelopment of the site would likely detract from or remove the heritage Church, and would also greatly impact upon the community. Hence it is unlikely that this site will be used for redevelopment.

Remaining Sites

The Case Studies illustrate the advantages and disadvantages of allowing development on each site to utilise the bonus provisions of Height 22m and FSR 1.65:1. Whilst many of the remaining sites are likely to undergo redevelopment or regeneration in the future, it is advised that an approach involving Multi-Unit Housing and smaller scale RFB designs would be more appropriate for many of the sites, whilst still achieving the desired outcomes outlined in the BBDCP2013 and BBLEP2013.

For example Site G would be able to accommodate an increase in density, however not to the extents that the bonus provisions allow. This site has 3 dwellings along Wilson Street which are unlikely to amalgamate, however the remaining 4 lots would provide an adequate site to house a smaller development. A smaller development (i.e. one that adhered to the current LEP controls and not the bonus provisions) would be able to provide a greater level of amenity for residents within such a development, whilst also not greatly increasing the local traffic along Rancom Street. The site is also ideally located adjacent to the Banksmeadow Neighbourhood Centre, and frequent public transport services on Botany Road.

A development which takes advantage of the bonus provisions on this site is likely to: create increased overshadowing to neighbours; unreasonably increase the amount of local traffic to Rancom Street; not be in keeping with the BBDCP2013 controls; and hence not provide a good urban design outcome.

However a development which is more sensitive to the surrounding area is likely to add vibrancy and density to the local centre without compromising the character of the neighbourhood.

Conclusion

Hence the outcomes of this study indicate that Site F would adequately accommodate a development which utilises the bonus provisions, however the remaining sites would benefit from developments which are more sensitive to their surroundings and are in keeping with the controls outlined in the BBLEP2013.



2-64 Miles Street

Mascot

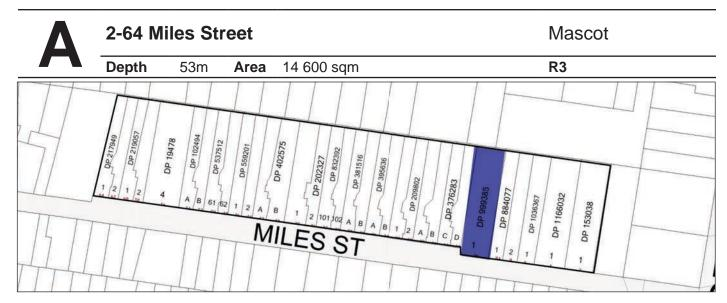
Depth 53m Area 14 600 sqm R3



Site Affectations:

- Road Widening EPI Land Reserve Acquisition map under BBLEP 2013
- SEPP (Exempt and Complying Development) Groundwater Exclusion Zone Schedule 5
- · Clause 6.1 of the BBLEP 2013 Class 4 Acid Sulfate Soil
- Australian Noise Exposure Forecast 2033 20-25 Contours
- Anecdotal evidence of flooding
- 1 Heritage Item
- No Strata Titles

- An RFB may be appropriate for this site, as the depth may accommodate an RFB at the rear, and lower scale
 multi-unit dwellings at the front boundary in keeping with the BBDCP2013 controls.
 - A number of RFB's along Gardeners Road immediately to the north have been approved or are currently being assessed.
 - The site is close to Mascot train station and regular buses along Botany Road and Gardeners Road, and as such may be an appropriate location for increased residential density, provided the neighbouring properties are not adversely affected by the development.
 - The lots on the site are DP not Strata Titles, which would make the amalgamation of sites easier.
- A large number of dwellings are required to amalgamate for this bonus provision to be attained. As at least 4
 dwellings would need to amalgamate to achieve 2000sqm, it is unlikely that this site would become available
 in the near future. A number of amalgamations would involve demolition of the heritage item.
 - Miles Street would suffer due to any increase in local traffic as a result of an RFB or general increase in density. Miles Street effectively has only one lane of traffic due to the narrow width of the street and parking on both sides of the street. Hence Miles Street is inappropriate for any additional traffic, and subsequently an RFB.
 - Due to the irregular nature of the existing lots, certain sites would need to be amalgamated, thereby lessening the likelihood of amalgamation. See cadastre over page.
 - This site falls within Urban Block 2 Miles Street sub Precinct, as outlined in Part 9A of the BBDCP2013.
 On 22 May 2013 Council resolved to investigate alternative development outcomes for Block 2, which was removed from the DCP. Council wishes to consult the community further on what the outcomes for the Miles Street sub Precinct should be.
 - The southern side of the street consists of single storey detached dwellings. An increase in density to
 the northern side of the street would be inconsistent with the character of the area, and would create an
 incompatible streetscape.
 - Miles Street is subject to flooding, and as such increasing the density in an area which is prone to flooding would increase the risk of residents and property.



ADDRESS	PARCEL	PROPERTY	USE	DA	SIZE	AMALG/	AMATIO	NS								
'						1 2 3	4 5	6	7 8	9 :	10 11	. 12 13	3 14 1	5 16 1	7 18	19
64 Miles Street	11752	LOT 1 DP 217949	RES		360											
62 Miles Street	11751	LOT 2 DP 217949	RES	•	314											
60 Miles Street	11750	LOT 1 DP 219057	RES		324											
58 Miles Street	11749	LOT 2 DP 219057 SUB TO DRAIN	RES		323	37										
56 Miles Street	11748	LOT 4 DP 19478	RES	•	1015	33										
54 Miles Street	11747	LOT A DP 102494	RES		371	2033										
52 Miles Street	11746	LOT B DP 102494	RES		339	7	Č.									
50 Miles Street	11745	LOT 61 DP 537512	RES		370	7000	Ő									
48 Miles Street	11744	LOT 62 DP 537512	RES		342											
46 Miles Street	11743	LOT 1 DP 559201	RES		379		32									
44 Miles Street	11742	LOT 2 DP 559201	RES		335		2135									
42 Miles Street	11741	LOT A DP 402575	RES	•	361		23									
40 Miles Street	11740	LOT B DP 402575 EASEMENT(S)	RES		567		2353	7								
38 Miles Street	11739	LOT 1 DP 202327 EASEMENT(S)	RES		569			2211	99							
36 Miles Street	11738	LOT 2 DP 202327	RES	•	234				2066 26							
32 Miles Street	11735	LOT 101 DP 832392	RES		394				20 2126							
32 Miles Street	11736	LOT 102 DP 832392	RES		357											
30 Miles Street	11733	LOT A DP 381516	RES		362					88						
28 Miles Street	11732	LOT B DP 381516	RES	•	352					2268						
26 Miles Street	11731	LOT A DP 395636	RES		356						82					
24 Miles Street	11730	LOT B DP 395636	RES		357						2178					
22 Miles Street	11729	LOT 1 DP 209802	RES		351						35					
20 Miles Street	11728	LOT 2 DP 209802	RES		357						2135					
18 Miles Street	11727	LOT A DP 376283	RES		350							24				
16 Miles Street	11726	LOT B DP 376283	RES		353							2124				
14 Miles Street	11725	LOT C DP 376283	RES		352							28	2			
12 Miles Street	11724	LOT D DP 376283	RES		345							2108	73			
10 Miles Street	11723	LOT 1 DP 999385	RES		873								2273	5		
8A Miles Street	11719	LOT 1 DP 884077	RES		437								22	33		
8 Miles Street	11720	LOT 2 DP 884077	RES		438									2093	26	
6 Miles Street	11718	LOT 1 DP 1036367	RES		544									20	59	
4 Miles Street	11717	LOT 1 DP 1166032	RES		941										2359	91
2 Miles Street	11716	LOT 1 DP 153038	RES		876											2361
			33 RES		14598											

Address	DA/CDC	Proposal	Status
62 Miles Street	CDC-14(6)	Alts and ads	Completed
42 Miles Street	DA-12(245)	Alts and ads	Completed
36 Miles Street	DA-10(114)	Alts and ads	Completed
28 Miles Street	DA-10(197)	Alts and ads	Completed



2-64 Miles Street

Mascot

Depth 53m Area 14 600 sqm

R3













459-487 Gardenders Road

Roseberry

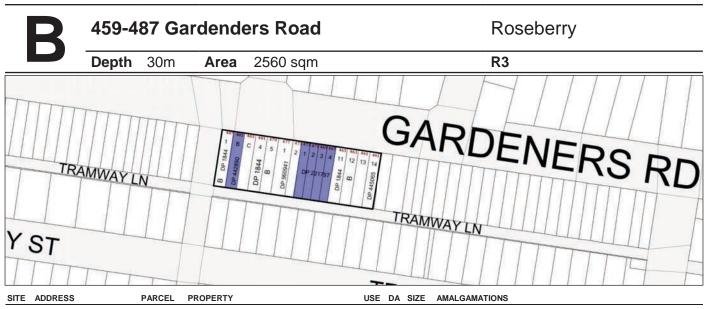
Depth 30m Area 2560 sqm R3



Site Affectations:

- SEPP (Exempt and Complying Development) Groundwater Exclusion Zone Schedule 5
- Clause 6.1 of the BBLEP 2013 Class 5 Acid Sulfate Soil
- Australian Noise Exposure Forecast 2033 20-25 Contours
- Anecdotal evidence of flooding
- 5 Heritage Items
- No Strata Titles

- The site has three street frontages: to Gardeners Road; Tramway Lane and Middlemiss Street. This would allow any development adequate access for vehicles and support the increase in local traffic.
 - The site is ideally located for access to amentities and public transport along Gardeners Road and Botany Road.
 - There are no Strata Titles, which would make the aquisition of sites more likely.
 - A minimum of 12 lots (residential and commercial) are required to amalgamate to achieve the bonus provisions.
 - As the site contains 5 heritage items, spread through the site, and hence included in the amalgamated area, the items would need to be destroyed to allow for any development on the site. This is unlikely due to the number of heritage items, and the significance that this loss would have on the streetscape. A heritage study would be required to assess the impact of such an outcome.
 - The site has evidence of inundation in a 1 in 100 year flood. Hence it is not ideal to increase the residential density on this site.
 - The depth of the site is not able to accommodate an RFB in accordance with the current controls of the BBDCP2013.



459-461 Gardeners Road	7032	LOT 14 DP 445065	COM	•	178	
459-461 Gardeners Road	7031	LOT 13 DP 445065	COM		344	
463 Gardeners Road	7030	LOT 12 SEC B DP 1844	RES •	•	176	
465 Gardeners Road	7029	LOT 11 SEC B DP 1844	RES		184	
467 Gardeners Road	7028	LOT 4 DP 221797	RES •	•	136	
469 Gardeners Road	7027	LOT 3 DP 221797	RES		136	
471 Gardeners Road	7026	LOT 2 DP 221797	RES		136	
473 Gardeners Road	7025	LOT 1 DP 221797	RES		136	
475 Gardeners Road	7024	LOT 2 DP 960941	RES		135	
477 Gardeners Road	7023	LOT 1 DP 960941	RES		225	
479 Gardeners Road	7022	LOT 5 SEC B DP 1844	RES		183 φ	
481 Gardeners Road	7021	LOT 4 SEC B DP 1844	RES •	•	177 🖔	47
483 Gardeners Road	7020	LOT C DP 442890	RES		179	21,
485 Gardeners Road	7019	LOT B DP 442890	RES •	•	175	7
487 Gardeners Road	7018	LOT 1 SEC B DP 1844	RES		177	27
			15 RES		2677	

Address	DA/CDC	Proposal	Status	
459-461 Gardeners Road	CDC-13(94)	Change of Use	Complete	
463 Gardeners Road	DA-12(72)	Change of Use	Complete	
467 Gardeners Road	DA-10(65)	Alts and Ads to Heritage Item	Complete	
481 Gardeners Road	DA-14(14)	Alts and Ads	Approved	
485 Gardeners Road	DA-10(176)	Alts and Ads to Heritage Item	Complete	





1069 Botany Road 2-20 Tunbridge Street

Mascot

Depth 27m Area 2 933 sqm

R3



Site Affectations:

- · Clause 6.1 of the BBLEP 2013 Class 4 Acid Sulfate Soil
- Australian Noise Exposure Forecast 2033 20-25 and 25-30 Contours
- Anecdotal evidence of flooding
- No Strata Titles

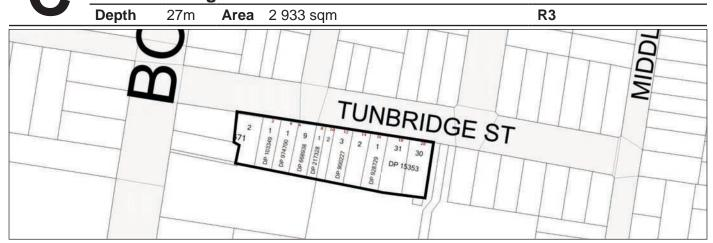
- The site is located close to Botany Road, and consequently a range of public transport options, and amenities.
 - There are no Strata Titles, which would make the aquisition of sites more likely.
- A minimum of 8 dwellings are required to amalgamate to achieve the bonus provisions.
 - The depth of the site is unable to accommodate an RFB in accordance with the current controls of the BBDCP2013.
 - An RFB would not be appropriate for the streetscape which consists predominately of single storey detached dwellings in a range of styles.
 - The site has evidence of inundation in a 1 in 100 year flood. Hence it is not ideal to increase the residential density on this site.





2-20 Tunbridge Street Depth 27m Area 2 93

Mascot



ADDRESS	PARCEL	PROPERTY	USE	DA SIZE	AMALGAMAT
					1 2 3
1069 Botany Road	2918	LOT 2 DP 521671	RES	• 31	3
2 Tunbridge Street	14878	LOT 1 DP 103349	RES	25	3
4 Tunbridge Street	14877	LOT 1 DP 974700	RES	25	9
6 Tunbridge Street	14876	LOT 9 DP 668938	RES	25	3
8 Tunbridge Street	14875	LOT 1 DP 217328	RES	14	8
10 Tunbridge Street	14874	LOT 2 DP 217328	RES	13	5
12 Tunbridge Street	14873	LOT 3 DP 900227	RES	28	2
14 Tunbridge Street	14872	LOT 2 DP 900227	RES	27	2 🙊
16 Tunbridge Street	14871	LOT 1 DP 928729	RES	28	
18 Tunbridge Street	14870	LOT 31 DP 15353	RES	37	
20 Tunbridge Street	14869	LOT 30 DP 15353	RES	36	
			11 RFS	293	3

Address	DA/CDC	Proposal	Status
1069 Botany Road	DA-11(225)	Change of use	Approved









24-36 Tunbridge Street 38-42 Middlemiss Street

Mascot

Depth 30m Area 3 438 sqm

R3



Site Affectations:

- Clause 6.1 of the BBLEP 2013 Class 4 Acid Sulfate Soil
- Australian Noise Exposure Forecast 2033 20-25 and 25-30 Contours
- Anecdotal evidence of flooding

- + The site is located close to Botany Road, and consequently a range of public transport options, and amenities.
 - There are no Strata Titles, which would make the aquisition of sites more likely.
- A minimum of 6 dwellings are required to amalgamate to achieve the bonus provisions.
 - The depth of the site is unable to accommodate an RFB in accordance with the current controls of the BBDCP2013.
 - An RFB would not be appropriate for the streetscape which consists predominately of single storey detached dwellings in a range of styles.
 - The site has evidence of inundation in a 1 in 100 year flood. Hence it is not ideal to increase the residential density on this site.



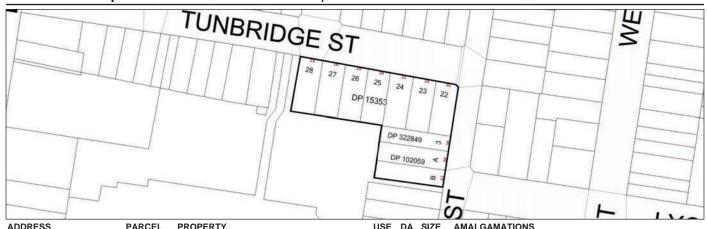


D

24-36 Tunbridge Street 38-42 Middlemiss Street

Mascot

Depth 30m **Area** 3 438 sqm **R3**



ADDRESS	PARCEL	PROPERTY	USE	DA SIZ	'E A	MAL	GAN	/IATI	ION	S
						1 2	3	4	5	
24 Tunbridge Street	14722	LOT 28 DP 15353	RES		361					Т
26 Tunbridge Street	14721	LOT 27 DP 15353	RES		358					
28 Tunbridge Street	14720	LOT 26 DP 15353	RES		350					
30 Tunbridge Street	14719	LOT 25 DP 15353	RES	•	344					
32 Tunbridge Street	14718	LOT 24 DP 15353	RES		346 დ	3				
34 Tunbridge Street	14717	LOT 23 DP 15353	RES		340	57				
36 Tunbridge Street	14716	CNR LOT 22 DP 15353	RES		329	206	60			
38 Middlemiss Street	11703	LOT 3 DP 322849	RES		301		200	88		
40 Middlemiss Street	11702	LOT A DP 102059	RES		368			\circ	25	
42 Middlemiss Street	11701	LOT B DP 102059	RES	•	341				202	
			10 RES	;	3438					

Address	DA/CDC	Proposal	Status
30 Tunbridge Street	DA-10(456)	Alts and Ads	Completed
42 Middlemiss Street	DA-11(33)	Alts and Ads	Completed









44-58 Middlemiss Street

Mascot

Depth 40m Area 2 524 sqm

R3



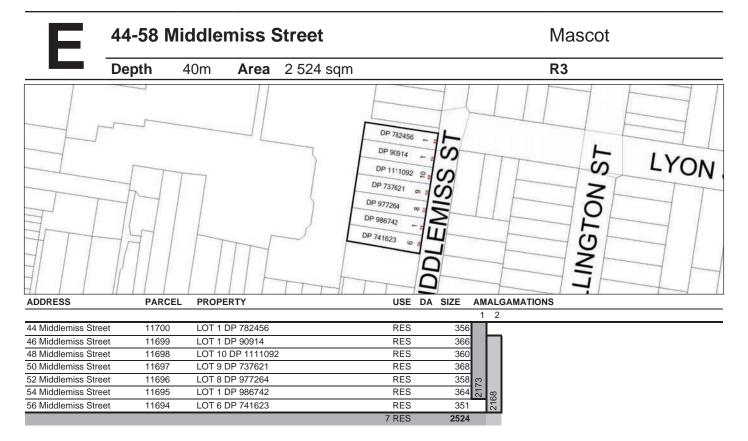
Site Affectations:

- Clause 6.1 of the BBLEP 2013 Class 4 Acid Sulfate Soil
- Australian Noise Exposure Forecast 2033 20-25 and 25-30 Contours
- · Anecdotal evidence of flooding
- No Strata Titles

- The site is located close to Botany Road, and consequently a range of public transport options, and amenities.
 - There are no Strata Titles, which would make the aquisition of sites more likely.
- A minimum of 6 dwellings are required to amalgamate to achieve the bonus provisions.
 - The depth of the site is unlikely to accommodate an RFB in accordance with the current controls of the BBDCP2013.
 - An RFB would not be appropriate for the streetscape which consists predominately of single storey detached dwellings in a range of styles.
 - The site has evidence of inundation in a 1 in 100 year flood. Hence it is not ideal to increase the residential density on this site.





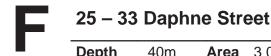


No DA/CDC's have been received in the last 5 years.









40m

Area

Botany

R3

Site Affectations:

SEPP (Exempt and Complying Development) Groundwater Exclusion Zone - Schedule 5

3 060 sam

Clause 6.1 of the BBLEP 2013 - Class 4 Acid Sulfate Soil

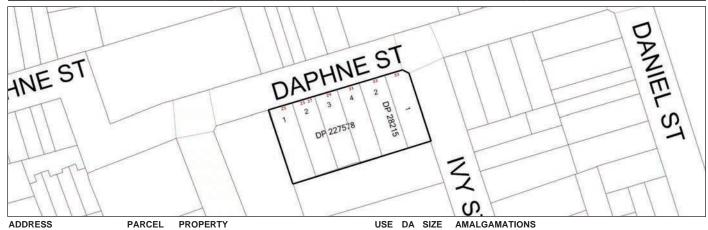
- Australian Noise Exposure Forecast 2033 25-30 Contours
- Anecdotal evidence of flooding
- APA High Pressure Pipeline Zone of Influence

- The site is within 250m of Botany shops and multiple bus routes to the City and Gore Hill.
 - Daphne Street has a number of applications for RFB's which have either been approved, or are currently being assessed. As such, the increase in density in this area makes this site an appropriate choice for development of an RFB.
 - Subject to the outcome of the appeal for 21-13 Daphne Street (currently in court), an approval may allow an RFB only with no multi-unit housing along the front and side boundaries. If this is the case, it would be recommended that any future development on 25-33 Daphne Street also be permitted to construct an RFB only, to remain in keeping with the surrounding streetscape.
 - Having multi-unit housing at the boundaries would not be suitable in this streetscape, nor appropriate on the width of the site.
 - The existing premises on the lots are industrial, and may be easier to obtain and subsequently amalgamate. A minimum of 4 lots are required to amalgamate to receive the bonus provisions. None of the lots are Strata Titled.
- An RFB without multi-unit dwellings at the boundaries of the site is not in keeping with the controls outlined in the BBDCP2013, however dependant on the outcome of surrounding applications this may result in being more in keeping with the streetscape, which satisfies the objectives of the BBDCP2013.
 - The site has evidence which shows the likelihood of inundation in a 1 in 100 year flood. Hence it may not be ideal to increase the residential density on this site.

25 – 33 Daphne Street

Botany

Depth 40m Area 3 060 sqm R3



				1	1 2
25 Daphne Street	4920	LOT 1 DP 227578 SUBJ TO ROW SE	IND	505	
27 Daphne Street	4921	LOT 2 DP 227578	IND	499	_
29 Daphne Street	4924	LOT 3 DP 227578	IND	499	
31 Daphne Street	4925	LOT 4 DP 227578	IND	493 2	
33 Daphne Street	4927	LOT 2 DP 28215	IND	574 🕄	29
33 Daphne Street	4926	LOT 1 DP 28215 SUBJ TO DRAINAGE EA	SEME IND	491	206
			6 IND	3060	

Address DA/CDC Proposal Status


No DA/CDC's have been received for the subject sites within the last 5 years. Below is the DA of neighbouring property.

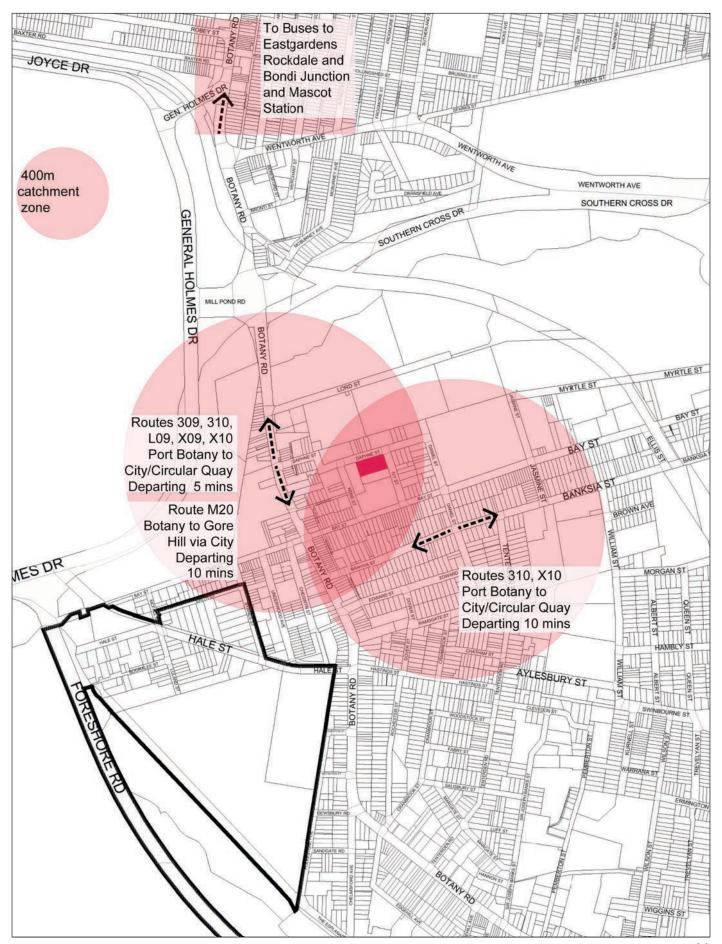
21-23 Daphne Street DA-13(193) Construction of 2 RFB Appealed




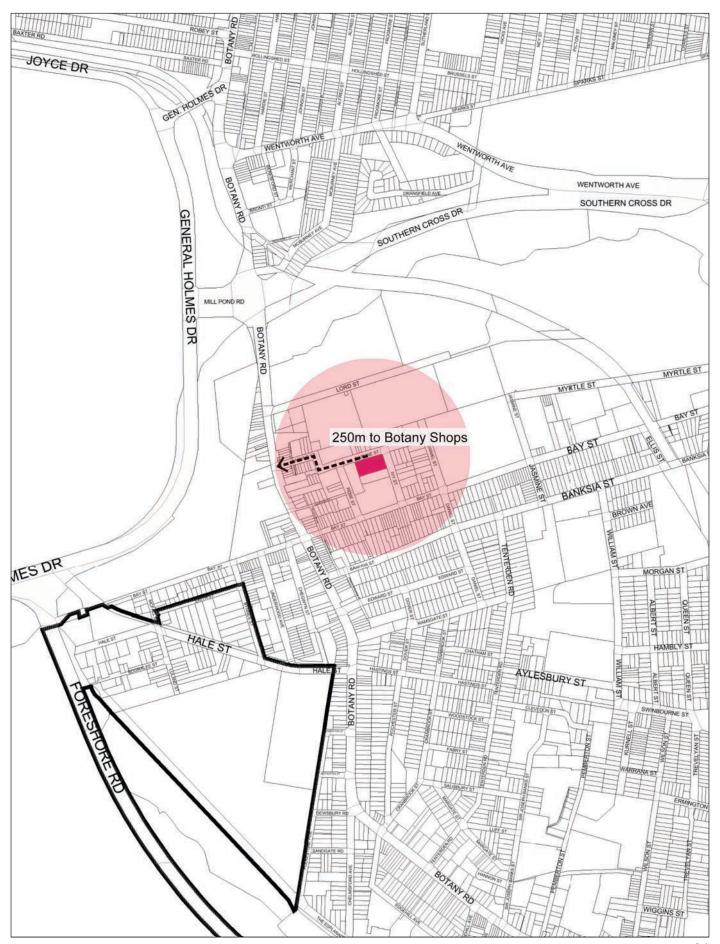














2-10 Rancom Street 3-5 Wilson Street

Botany

Depth 30m Area 2 827 sqm

R3



Site Affectations:

- SEPP (Exempt and Complying Development) Groundwater Exclusion Zone Schedule 5
- Clause 6.1 of the BBLEP 2013 Class 4 Acid Sulfate Soil
- Anecdotal evidence of flooding

- The site is located close to the Banksmeadow Neighbourhood Centre and Botany Road, and consequently a range of public transport options and amenities.
 - There are no Strata Titles, which would make the aquisition of sites more likely.
- A minimum of 5 lots consisting of industrial units and dwellings are required to amalgamate to achieve the bonus provisions.
 - The depth of the site is unlikely to accommodate an RFB in accordance with the current controls of the BBDCP2013.
 - It is unlikely that the Wilson Street sites (3 dwellings) would amalgamate with the 4 Rancom Street sites as 5A has recently completed the construction of a new dwelling. Should only the 4 Rancom Street lots amalgamate, the area would not be over 2000sqm, and as such not achieve the bonus provisions. Hence it is unlikely that these sites will amalgamate to achieve the bonus provisions.
 - The site has evidence which shows the likelihood of inundation in a 1 in 100 year flood. Hence it is not ideal to increase the residential density on this site.



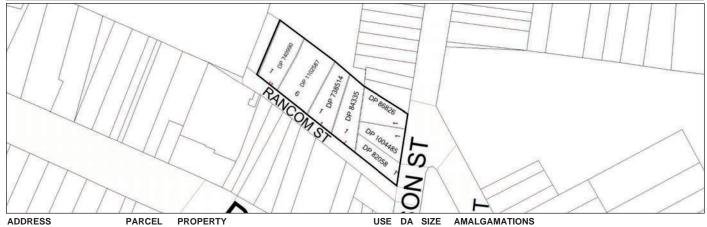




2-10 Rancom Street 3-5 Wilson Street

Botany

Depth 30m **Area** 2 827 sqm **R3**



ADDRESS	PARCEL	PROPERTY	USE D	A SIZE	AWALGA
					1 2
10 Rancom Street	12817	LOT 1 DP 740990	IND	439	
8 Rancom Street	12816	LOT 6 DP 1102587	RES	613	
4 Rancom Street	12815	LOT 1 DP 738514	IND	402	
2 Rancom Street	12814	LOT 1 DP 84335	IND	419	83
3 Wilson Street	16154	CNR LOT 1 DP 82058	RES	320	218
5 Wilson Street	16155	LOT 1 DP 1004485	RES	296	205
5A Wilson Street	16156	LOT 1 DP 86826	RES •	337	
			4 RES 3 IND	2827	

Address	DA/CDC	Proposal	Status
5A Wilson Street	DA-11(190)	Alts and Ads	Completed









41-45 Rhodes Street

Hillsdale

Depth 42m Area 2 212 sqm R3



Site Affectations:

- Clause 6.1 of the BBLEP 2013 Class 4 Acid Sulfate Soil
- No Strata Titles

- ♣ The site is located 5 minutes' walk from public transport.
 - Only 3 lots (2 industrial, 1 residential) have to amalgamate to achieve the bonus provisions.
 - There are no Strata Titles, which would make the aquisition of sites more likely.
- All 3 lots are required to amalgamate.
 - The depth of the site is unlikely to accommodate an RFB in accordance with the current controls of the BBDCP2013.
 - Depending on the results for the appeal for 39 Rhodes Street, an RFB may be constructed immediately to the south and west of the site.
 - Whilst these three sites may benefit from amalgamation to construct a residential building, the bonus provisions should not apply to the site, as it would not be in keeping with the surrounding streetscape. The current pattern for development is 3-4 storey walk ups. Should 39 Rhodes Street be approved, a 4 storey RFB willsit at the front of the site to the Rhodes Street boundary to appropriately address the streetscape. Hence a four storey development would be more in keeping with the character of the area and the streetscape.
 - The site is affected by the QRA study for transport of dangerous goods, and as such it is unlikely that a large increase in residential density would be approved on this site.

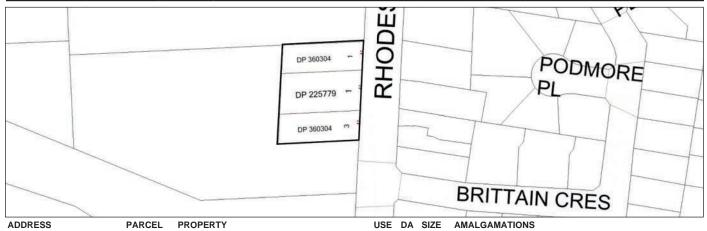
Н

41-45 Rhodes Street

Hillsdale

R3

Depth 42m Area 2 212 sqm



41 Rhodes Street 12946 LOT 3 DP 360304 IND 652
41 Rhodes Street 12945 LOT 1 DP 225779 IND 915
45 Rhodes Street 12944 LOT 1 DP 360304 RES 645

Address DA/CDC Proposal Status

No DA/CDC's have been received in the past 5 years for the subject lots. Below is the DA for the neighbouring site.

39 Rhodes Street DA-13(279) Construction of RFB Currently under appeal







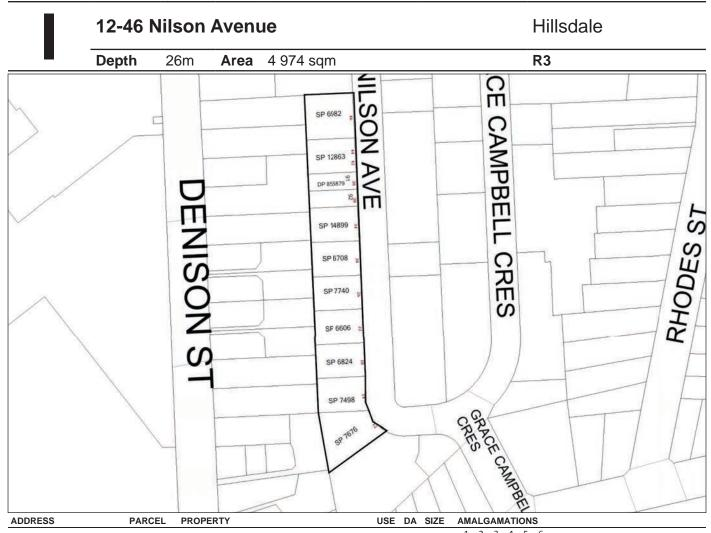
12-46 Nilson Avenue Hills-dale Depth 26m Area 4 974 sqm R3



Site Affectations:

- Clause 6.1 of the BBLEP 2013 Class 5 Acid Sulfate Soil
- SEPP (Exempt and Complying Development) Groundwater Exclusion Zone Schedule 5
- Risk Affectation Botany/Randwick Industrial Area Land Use Safety Study 2001
- BBDCP2013 Part 8 Character Precincts relating to transport risk and/or the residential consultation area
- · Most sites are Strata Titled as semi-detached housing

- The site is located 5 minutes' walk from public transport.
- A minimum of 8 dwellings (over 5 lots) are required to amalgamate to achieve the bonus provisions.
 - The majority of lots in the site have strata titles (semi-detached), and as such have 2 dwellings on each lot.
 Hence amalgamation is unlikely to occur.
 - The site was included in the Botany/Randwick Industrial Area Land Use Safety Study 2001.
 - The depth of the site is unable to accommodate an RFB in accordance with the current controls of the BBDCP2013.
 - An RFB would be inappropriate in the streetscape, and would adversely impact the surrounding properties.
 - The site is affected by the QRA study for transport of dangerous goods, and as such it is unlikely that a large increase in residential density would be approved on this site.



ADDRESS	PARCEL	PROPERTY	USE DA	SIZE	AMALG/	MATI	ONS
					1 2	3 4	5 (
12 Nilson Avenue	12149	SP 7676 ON LOTS 1,4 SP 64793 & LOT	S 1,2 DP 224496	664			
	12150	LOT 1 SP 7676	RES				
	12151	LOT 2 SP 7676	RES				
	12152	LOT 3 SP 7676	RES				
14-16 Nilson Avenue	12145	SP 7498 ON LOT 3 DP 224496		462			
	12146	LOT 1 SP 7498	RES				
	12147	LOT 2 SP 7498	RES				
18-20 Nilson Avenue	12141	SP 6824 ON LOT 4 DP 224496		462			
	12142	LOT 1 SP 6824	RES				
	12143	LOT 2 SP 6824	RES		64		
22-24 Nilson Avenue	12137	SP 6606 ON LOT 5 DP 224496		462	20		
	12138	LOT 1 SP 6606	RES				
	12139	LOT 2 SP 6606	RES				
26-28 Nilson Avenue	12131	SP 7740 ON LOT 2 DP 224496		462			
	12132	LOT 1 SP 7740	RES				
	12133	LOT 2 SP 7740	RES		80		
30-32 Nilson Avenue	12127	SP 6708 ON LOT 7 DP 224496		462	2308		
	12128	LOT 1 SP 6708	RES				
	12130	LOT 2 SP 6708	RES			3	
34-36 Nilson Avenue	12124	SP 14899 ON LOT 8 DP 224496		462	3080		
	12125	LOT 1 SP 14899	RES				
	12126	LOT 2 SP 14899	RES			31	
38 Nilson Avenue	12122	LOT 92 DP 855879	RES	234		2081	
40 Nilson Avenue	12123	LOT 91 DP 855879	RES	232			12
42-44 Nilson Avenue	12119	SP 12863 ON LOT 10 DP 224496		462	!	6	231
	12120	LOT 1 SP 12863	RES ●				
	12121	LOT 2 SP 12863	RES				1
46 Nilson Avenue	12115	SP 6982 ON LOT 6 DP 232424		613	1		
	12116	LOT 1 SP 6982	RES				2
	12117	LOT 2 SP 6982	RES				2002
			21 RES	4974			

Address	DA/CDC	Proposal	Status
42 Nilson Avenue	DA-10(418)	Alts and Ads	Completed

12-46 Nilson AvenueHillsdaleDepth26mArea4 974 sqmR3











J

1A-19A Rhodes Street

Hillsdale

Depth 40-50m **Area** 5 418 sqm

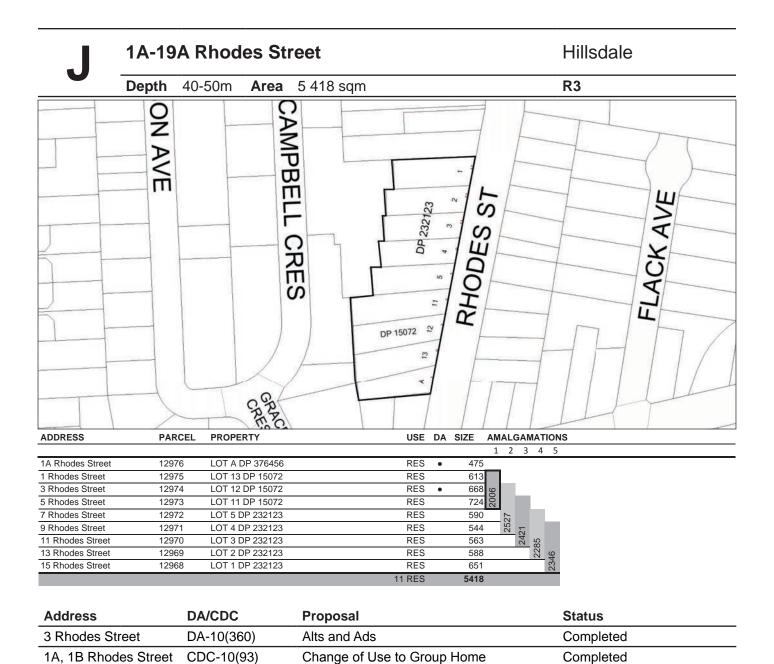
R3



Site Affectations:

- SEPP (Exempt and Complying Development) Groundwater Exclusion Zone Schedule 5
- Clause 6.1 of the BBLEP 2013 Class 5 Acid Sulfate Soil
- BBDCP2013 Part 8 Character Precincts relating to transport risk and/or the residential consultation area
- Risk Affectation Botany/Randwick Industrial Area Land Use Safety Study 2001
- No Strata Titles

- ♣ The site is located 2 minutes' walk from public transport.
 - There are no Strata Titles, which would make the aquisition of sites more likely.
- A minimum of 3 lots are required to amalgamate to achieve the bonus provisions.
 - The depth of the site is unlikely to accommodate an RFB in accordance with the current controls of the BBDCP2013.
 - The site was included in the Botany/Randwick Industrial Area Land Use Safety Study 2001.
 - 1A and 1B Rhodes Street currently operates as group housing. Any amalgamation would be unlikely with this lot.
 - The site is affected by the QRA study for transport of dangerous goods, and as such it is unlikely that a large increase in residential density would be approved on this site.





J

1A-19A Rhodes Street

Hillsdale

Depth 40-50m **Area** 5 418 sqm

R3











2-18 Rhodes Street 52-56 Beauchamp Street

Hillsdale

R3

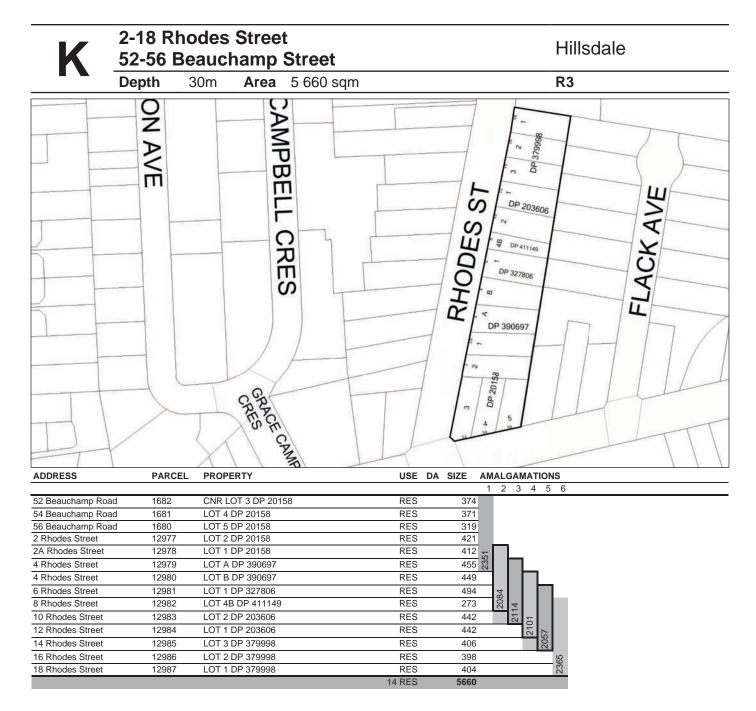
Depth 30m Area 5 660 sqm



Site Affectations:

- Clause 6.1 of the BBLEP 2013 Class 5 Acid Sulfate Soil
- Risk Affectation Botany/Randwick Industrial Area Land Use Safety Study 2001
- No Strata Titles

- The site is located 2 minutes' walk from public transport.
 - There are no Strata Titles, which would make the aquisition of sites more likely.
- A minimum of 5 dwellings are required to amalgamate to achieve the bonus provisions.
 - The site was included in the Botany/Randwick Industrial Area Land Use Safety Study 2001.
 - The depth of the site is unlikely to accommodate an RFB in accordance with the current controls of the BBDCP2013.
 - The site is affected by the QRA study for transport of dangerous goods, and as such it is unlikely that a large increase in residential density would be approved on this site.



No DA/CDC's have been received within the last 5 years.



K

2-18 Rhodes Street 52-56 Beauchamp Street

Hillsdale

Depth 30m Area 5 660 sqm

R3









34-42 Beauchamp Road

Hillsdale

Depth	50m	Area	2 914 sqm	R3
-------	-----	------	-----------	----



Site Affectations:

- SEPP (Exempt and Complying Development) Groundwater Exclusion Zone Schedule 5
- Clause 6.1 of the BBLEP 2013 Class 4 and 5 Acid Sulfate Soil
- BBDCP2013 Part 8 Character Precincts relating to transport risk and/or the residential consultation area
- Risk Affectation Botany/Randwick Industrial Area Land Use Safety Study 2001
- No Strata Titles

- ♣ The site is located 2 minutes' walk from public transport.
 - There are no Strata Titles, which would make the aquisition of sites more likely.
- A minimum of 4 dwellings are required to amalgamate to achieve the bonus provisions.
 - The site was included in the Botany/Randwick Industrial Area Land Use Safety Study 2001.
 - The site is affected by the QRA study for transport of dangerous goods, and as such it is unlikely that a large increase in residential density would be approved on this site.

34-42 Beauchamp Road Hillsdale Depth 50m Area 2 914 sqm R3 ADDRESS USE DA SIZE AMALGAMATIONS PARCEL PROPERTY 34 Beauchamp Road 1691 LOT 22 DP 15072 RES 587 36 Beauchamp Road 1690 LOT 21 DP 15072 RES 584 LOT 20 DP 15072 38 Beauchamp Road 1689 RES 575 40 Beauchamp Road LOT 19 DP 15072 1688 RES 586 CNR LOT 18 DP 15072 42 Beauchamp Road 1687 RES 581

No DA/CDC's have been received within the last 5 years.







M

12-14 Maloney Street 1-7 Evans Avenue 2-20 Mascot Drive

Eastlakes

Depth 30m Area 7 426 sqm R4



Site Affectations:

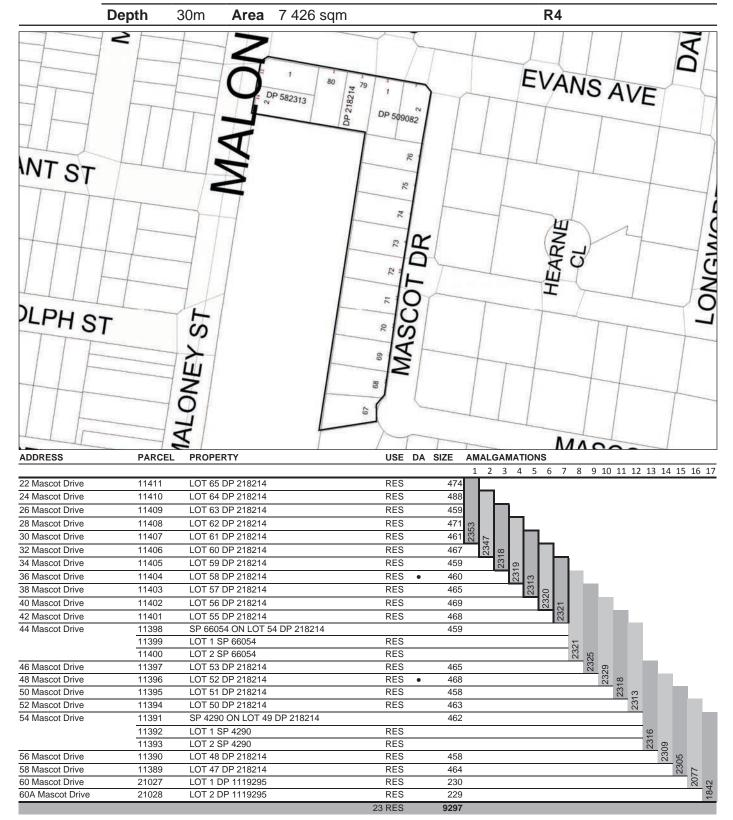
- Australian Noise Exposure Forecast 2033 20-25 Contours
- · Anecdotal evidence of flooding
- A number of Strata Titles and Dual Occupancies

- The site is located 2 minutes' walk from public transport and Eastlakes local centre.
- A minimum of 5 lots are required to amalgamate to achieve the bonus provisions.
 - The majority of lots within the site contain 2 dwellings.
 - The depth of the site is unlikely to accommodate an RFB in accordance with the current controls of the BBDCP2013.
 - An RFB may not be appropriate for the existing streetscape.
 - Mascot Drive can not accomodate a large increase in local traffic.

M

12-14 Maloney Street 1-7 Evans Avenue 2-20 Mascot Drive

Eastlakes



No DA/CDC's have been received in the past 5 years.

M

12-14 Maloney Street 1-7 Evans Avenue 2-20 Mascot Drive

Eastlakes

Depth 30m Area 7 426 sqm

R4











N

22-60A Mascot Drive

Eastlakes

Depth 30m Area 9 297 sqm

R4



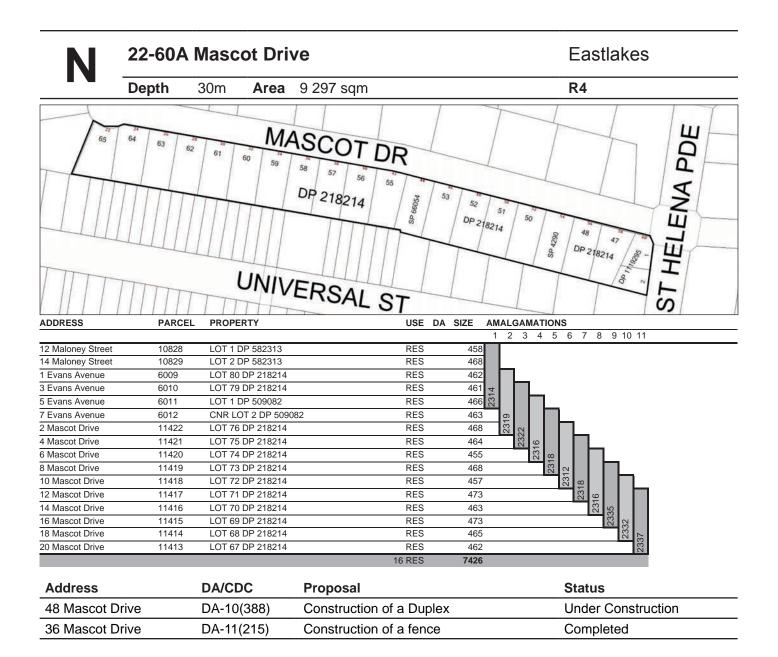
Site Affectations:

- Australian Noise Exposure Forecast 2033 20-25 Contours
- Anecdotal evidence of flooding
- A number of Dual Occupancies

- The site is located 2 minutes' walk from public transport and Eastlakes local centre.
- A minimum of 5 lots are required to amalgamate to achieve the bonus provisions.
 - The majority of lots within the site contain 2 dwellings.
 - The depth of the site is unlikely to accommodate an RFB in accordance with the current controls of the BBDCP2013.
 - An RFB may not be appropriate for the existing streetscape.
 - Mascot Drive can not accomodate a large increase in local traffic.









1331 Botany Road Depth 50m Area 2609 sqm R3

Site Affectations:

- Australian Noise Exposure Forecast 2033 25-30 Contours
- Anecdotal evidence of flooding
- Clause 6.1 of the BBLEP 2013 Class 4 Acid Sulfate Soil
- SEPP (Exempt and Complying Development) Groundwater Exclusion Zone Schedule 5
- Anecdotal evidence of flooding
- No Strata Titles
- St Michaels Anglican Church

- The site has two street frontages: to Botany Road and Lord Street. This would allow any development adequate access for vehicles.
 - The site is ideally located for access to amentities (Botany Local Centre) and public transport, and offers an opportunity to create a gateway building for Botany.
 - The lots are currently occupied by the one Church, and hence the lots are more easily aquired.
 - Only 2 lots need to amalgamate to achieve to bonus provisions.
- The Church and surrounding site/curtilage are heritage listed, and as such would be unlikely to be redeveloped.
 - The site currently accommodates a Church building and associated gardens, which provide significant cultural use and importance. Aquisition and demolition of the Church would likely face significant resistance from the community.
 - The site has evidence which shows the likelihood of inundation in a 1 in 100 year flood. Hence it is not ideal to increase the residential density on this site.
 - The site is within the 25-30 ANEF contour, and additional residential development would need to mediate this noise appropriately.

Depth 50m Area 2609 sqm R3

SITE	ADDRESS	PARCEL	PROPERTY	USE	DA	SIZE	AMALGAMATIONS
							1
	1331 Botany Road	2775	LOT 1 DP 593463	CHU	•	2609	60
U	1331 Botany Road	2776	LOT 3 DP 593463	CHU	•		50
				1 CHU		2609	

Address	DA/CDC	Proposal	Status
1331 Botany Road	DA-12(198)	Application for Monthly Market	Withdrawn





Part 2	
Sites over 2000sqm with no Development Applications or Approvals (since 2010).	

Findings

A number of the sites investigated are determined to be unsuitable for development which is built to the bonus provisions. A variety of factors have influenced this outcome including:

- information regarding the likelihood of flooding in the area and the associated risks;
- urban design factors including desired future character, streetscape, site size and suitability, and traffic and access concerns.

The Case Studies illustrate the advantages and disadvantages of allowing development on each site to utilise the bonus provisions of Height 22m and FSR 1.65:1. Whilst many of the remaining sites are likely to undergo redevelopment or regeneration in the future, it is advised that an approach involving Multi-Unit Housing and smaller scale RFB designs would be more appropriate for many of the sites, whilst still achieving the desired outcomes outlined in the BBDCP2013 and BBLEP2013. Developments which are more sensitive to the surrounding area are likely to add vibrancy and density to the local centre without compromising the character of the neighbourhood.

Conclusion

Hence the outcomes of this study indicate that all of the sites would cause significant adverse impact upon the adjacent properties. However the sites would benefit from developments which are more sensitive to their surroundings and are in keeping with the controls outlined in the BBLEP2013.

10 - 12 Middlemiss Street

Rosebery

R3

Depth Varies **Area** 17700 sqm

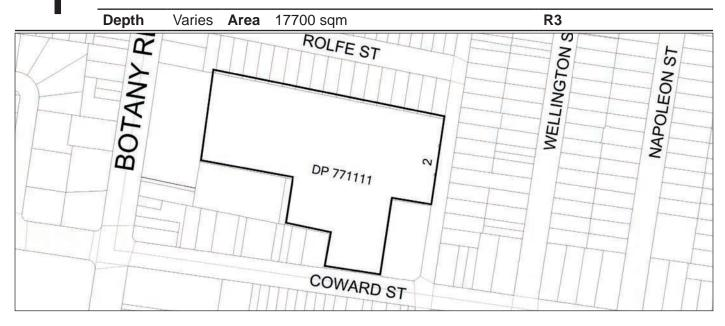


Site Affectations:

- · Site is in the vicinity of a number of heritage items
- Anecdotal evidence of flooding
- Clause 6.1 of the BBLEP 2013 Class 4 Acid Sulfate Soil
- Australian Noise Exposure Forecast 2033 20-25 Contours
- No Strata Titles
- Currently Department of Housing Property

- The site has two street frontages: to Coward Street and Middlemiss Street. This would allow any development adequate access for vehicles to and from the site.
 - The site is within walking distance of Mascot Local Centre, Mascot Station Precinct and Rosebery Local Centre. It is well located for access to amenities and public transport.
- The site currently accommodates a number of D.O.H townhouses. Redevelopment of this site will necessitate
 the rehousing of these residents elsewhere.
 - The site has evidence which shows the likelihood of inundation in a 1 in 100 year flood. Hence it is not ideal to drastically increase the residential density on this site.
 - The site is within the 20-25 ANEF contour, and additional residential development would need to mediate this
 noise appropriately.
 - The site does offer opportunity to increase the density, however due to the immediate context of low density housing patterns, it would be inappropriate to build a development which meets the 22m height limit, and the 1.65:1 density. Attaining the maximum permissible height would impose overlooking issues upon the existing private open spaces of adjacent residents, as well as increased overshadowing. This would likely result in lack of amenity for the existing residents. A medium density residential development would be more suited to this location, should an increase in density be required, as it would be better able to respond to the existing low density adjacent properties in an appropriate manner.
 - An increase to high density on this site would likely put an additional burden on the local bus network. The station is 15-20 minutes' walk away, and as such might not be accessible or the first choice to all residents. The buses which run along Botany Road currently experience maximum patronage at peak hours in both directions. Should a high density development be allowed on this site, the existing bus network would not be able to handle the increase. As such, an increased and improved public transport service should be provided in addition to any increase to high density residential.

10 - 12 Middlemiss Street Rosebery









16 Maloney Street

Eastlakes

 Depth
 60 m
 Area
 11200 sqm
 R4



Site Affectations:


- Australian Noise Exposure Forecast 2033 20-25 Contours
- Anecdotal evidence of flooding
- Clause 6.1 of the BBLEP 2013 Class 5 Acid Sulfate Soil
- Anecdotal evidence of flooding
- Currently Department of Housing Property

- The site has a large frontage to Maloney Street, allowing adequate access for vehicles to and from the site.
 - The site is ideally located for access to amenities at Eastlakes Local Centre and public transport along Gardeners Road.
- The site currently accommodates two D.O.H residential flat buildings. Redevelopment of this site will
 necessitate the rehousing of these residents elsewhere.
 - The existing buildings are already 10 storeys (approx. 35m), and are likely to be over the currently permissible FSR for the area. As the buildings are already achieving in excess of the bonus provisions, it is advisable that the existing buildings are retained or retrofit, as they are in reasonable condition and already provide a high density urban condition. Alternatively, if redevelopment is desired, it is advised that a medium density development would be more appropriate for this location, as it would be more in keeping with the adjacent context. The surrounding context is medium density residential, with predominately 2-3 storey walk ups and at grade parking.
 - The current buildings on the site have created an interesting urban condition with a park at the base of the towers. A number of members of the community frequent the park on a regular basis for entertainment and socialising. The impact of any redevelopment on the park and its users should be considered.
 - The site has evidence which shows the likelihood of inundation in a 1 in 100 year flood. Hence it is not ideal to increase the residential density on this site.
 - The site is within the 20-25 ANEF contour, and additional residential development would need to mediate this noise appropriately.

16 Maloney Street Eastlakes Area Depth R4 60 m 11200 sqm OAVE LONGWORTH AVE WANT ST MASCOT DR RANDOLPH ST MALONEY ST BARBER AVE HUMPHREY ST MASCOT DR







70 Mascot Drive

Eastlakes

Depth 45 m Area 2510 sqm R4

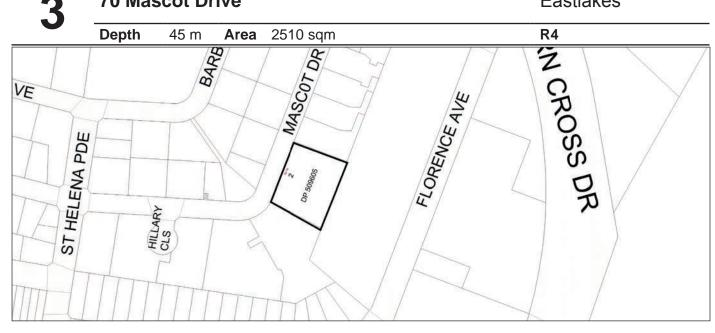


Site Affectations:

- · Anecdotal evidence of flooding
- Church of Jesus Christ

- The site is not affected by Acid Sulfate Soil or ANEF contours.
 - The site is ideally located for access to amenities at Eastlakes Local Centre and public transport along Gardeners Road.
- There is currently a Church on the site, which provides cultural value and significance. Acquisition and demolition of the Church would likely face significant resistance from the community.
 - The site has evidence which shows the likelihood of inundation in a 1 in 100 year flood. Hence it is not ideal to drastically increase the residential density on this site. The site currently accommodates two D.O.H residential flat buildings. Redevelopment of this site will necessitate the rehousing of these residents elsewhere.
 - If redevelopment is desired, it is advised that a medium density development would be more appropriate for this location, as it would be more in keeping with the adjacent context. The surrounding context is medium density residential, with predominately 2-3 storey walk ups and at grade parking.
 - The site has one street frontage to Mascot Drive. Mascot Drive is not a large road, and may require widening to accommodate additional traffic due to increased density if a development is to meet council's off street car parking requirements. There is already limited off street parking, and street parking, and as such an increase in density is likely to impact the amenity of the area.

70 Mascot Drive Eastlakes









1 Florence Avenue

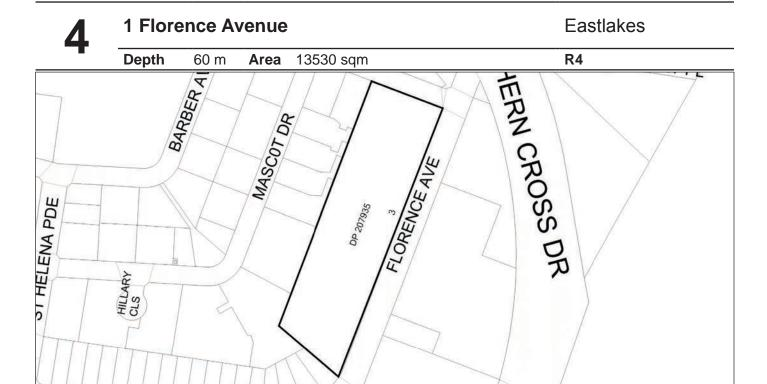
Eastlakes

Depth 60 m Area 13530 sqm R4

Site Affectations:

- · Anecdotal evidence of flooding
- Currently a Department of Housing Property

- The site has two street frontages: to Florence Avenue and Evans Avenue. This would allow any development adequate access to and from the site.
 - The site is ideally located for access to amenities at Eastlakes Local Centre and public transport along Gardeners Road.
 - The site currently accommodates two D.O.H residential flat buildings, and an at grade gar park which dominates much of the site. There is opportunity to enhance the site and create a more inviting public domain than the existing condition.
- The site currently accommodates two D.O.H residential flat buildings. Redevelopment of this site will
 necessitate the rehousing of these residents elsewhere.
 - The existing buildings are already 10 storeys (approx. 35m), and are likely to be over the currently permissible FSR for the area. As the buildings are already achieving in excess of the bonus provisions, it is advisable that the existing buildings are retained or retrofit, as they are in reasonable condition and already provide a high density urban condition. Alternatively, if redevelopment is desired, it is advised that a medium density development would be more appropriate for this location, as it would be more in keeping with the adjacent context. The surrounding context is medium density residential, with predominately 2-3 storey walk ups and at grade parking.
 - The current buildings on the site have created an interesting urban condition with a park at the base of the towers. A number of members of the community frequent the park on a regular basis for entertainment and socialising. The impact of any redevelopment on the park and its users should be considered.
 - The site has evidence which shows the likelihood of inundation in a 1 in 100 year flood. Hence it is not ideal to increase the residential density on this site.
 - Adjacent to the building is a school and childcare centre. Should redevelopment occur, medium density
 housing which is consistent with the current LEP controls for height and FSR would provide a better urban
 outcome for the area.









Slattery Place

Eastlakes

Depth Varies Area 19620sqm R4

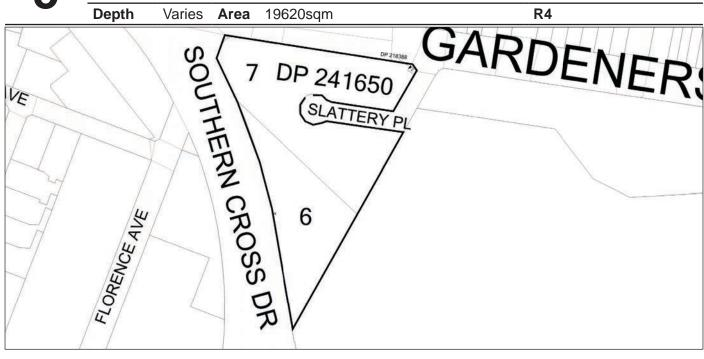


Site Affectations:

- · Anecdotal evidence of flooding
- Currently a Department of Housing Property
- · Road noise from Gardeners Road and Southern Cross Drive

- The site currently accommodates an internal road Slattery Place which allows appropriate access to and from the site. Increased development on the site is unlikely to adversely affect the traffic of Gardeners Road.
 - The site is ideally located for access to public transport along Gardeners Road.
 - The site is located between Lakes Golf Course, Gardeners Road and Southern Cross Drive. Redevelopment
 of the site will not adversely affect other properties, and hence can achieve the maximum density and height
 requirements.
 - The two lots which currently make up Slattery Place are both owned by Department of Housing.
- The site currently accommodates two D.O.H residential flat buildings, and a number of D.O.H townhouses.
 Redevelopment of this site will necessitate the rehousing of these residents elsewhere. Many of these residents are also elderly or disabled.
 - The site has evidence which shows the likelihood of inundation in a 1 in 100 year flood. Hence it is not ideal to increase the residential density on this site.
 - A development which achieves the bonus provisions is likely to be very similar to the existing conditions, simply with higher buildings. However due to the isolated nature of the site, this is likely to provide an unpleasant ground level which will suffer from overshadowing, minimal foot traffic, and a monoculture of uses. A new development should look at instead facilitating a vibrant ground level with a finer grain to create a more varied and pedestrian friendly precinct. Possible connections under Southern Cross Drive could be investigated to allow increased pedestrian movement to the local centre.

Slattery Place Eastlakes













96A Bay Street

Botany

Depth	65 m	Area	4111 sqm	R3
-------	------	------	----------	----



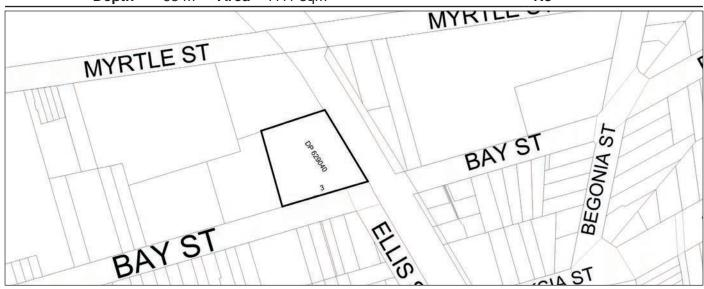
Site Affectations:

- Australian Noise Exposure Forecast 2033 20-25 Contours
- Anecdotal evidence of flooding
- Clause 6.1 of the BBLEP 2013 Class 4 Acid Sulfate Soil
- SEPP (Exempt and Complying Development) Groundwater Exclusion Zone Schedule 5
- APA High Pressure Gas Line Zone of Influence

- The site has only one street frontage, to Bay Street, however Bay Street is currently quite wide, and would be able to support increased residential density.
 - The site is located adjacent to a number of other recent residential flat buildings in the Bay Street Precinct. 96A is the last site in this area to be redeveloped.
 - The site is a 10 to 15 minute walk from Botany Town Centre with a range of amenities.
- The site is not so readily serviced by public transport, and would encourage most residents to drive as a result.
 This is not in line with ideals of higher density living close to frequent public transport to minimise trips taken by private vehicle.
 - The site currently houses a light industrial / commercial building, and a separate building with a residence and sculpture studio. This might pose issues in acquisition.
 - The site has evidence which shows the likelihood of inundation in a 1 in 100 year flood. Hence it is not ideal to increase the residential density on this site.
 - The site is within the 20-25 ANEF contour and is adjacent to the goods railway line. Any new residential development would need to mediate this noise appropriately.
 - The surrounding sites have been redeveloped as medium density housing. The southern side of Bay Street is
 characterized by detached dwellings. Given the adjacent context, location, and noise impacts, it is advisable
 that residential development should only occur on the site as medium density development. This would allow
 increased density whilst not compromising the amenity of the area.

6 96A Bay Street Botany

Depth 65 m Area 4111 sqm R3













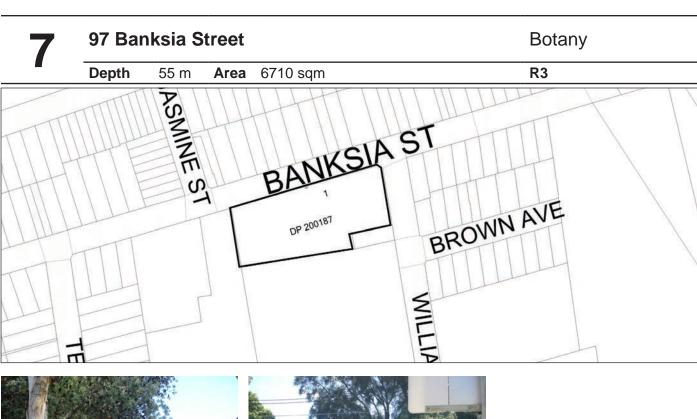
97 Banksia Street Botany



Site Affectations:

- Australian Noise Exposure Forecast 2033 20-25 Contours
- Anecdotal evidence of flooding
- Clause 6.1 of the BBLEP 2013 Class 4 Acid Sulfate Soil
- SEPP (Exempt and Complying Development) Groundwater Exclusion Zone Schedule 5
- APA High Pressure Gas Line Zone of Influence

- The site is currently occupied by one large warehouse.
 - The site has two street frontages: to Banksia Street and William Street. This would allow any development adequate access to and from the site.
 - The site is a 10 to 15 minute walk from Botany Local Centre and public transport.
 - Adjacent to the site are a number of residential developments. The current warehouse is not in keeping with
 the character of the area. New medium density housing would be appropriate for the scale of surrounding
 development however a RFB might not be in keeping with the streetscape of the immediate context.
- The site has evidence which shows the likelihood of inundation in a 1 in 100 year flood. Hence it is not ideal
 to increase the residential density on this site.
 - The site is within the 20-25 ANEF contour, and additional residential development would need to mediate this noise appropriately.
 - The area is characterized by detached dwellings, along Banksia and William Streets. The lots adjacent to
 the site have townhouses and internal roads. A development which utilises the bonus provisions of 22m and
 1.65:1 FSR would be out of scale and out of context for the area. A RFB of this size would cause significant
 overlooking issues to the private open spaces of adjacent properties, and would create an incoherent urban
 form.
 - A medium density residential development which is consistent with the existing controls would be more suited to the site, and would offer more opportunity to create a vibrant public domain, as well as ensuring that the amenity of adjacent properties is maintained.













10 Aylesbury Street

Botany

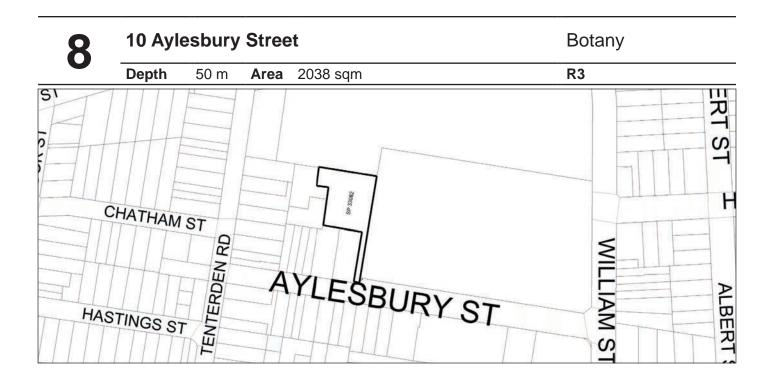
Depth 50 m Area 2038 sqm R3



Site Affectations:

- Australian Noise Exposure Forecast 2033 20-25 Contours
- Anecdotal evidence of flooding
- Clause 6.1 of the BBLEP 2013 Class 4 Acid Sulfate Soil
- SEPP (Exempt and Complying Development) Groundwater Exclusion Zone Schedule 5

- The site is surrounded by medium density residential developments to the north, east and west. To the south
 are two warehouses which front Aylesbury Street. Increased residential density would not impact upon the
 streetscape.
 - The site is a 10-15min walk away from Botany Local Centre and Swinbourne Neighbourhood Centre.
- The site is not ideally located for public transport options.
 - The site has no street frontage, only a driveway which connects the site to Aylesbury Street. This is likely to
 cause issues for medium or high density residential access to and from the site, creating congestion within
 the site.
 - A development which achieves the bonus provisions will cause overlooking and privacy issues for the existing adjacent dwellings.
 - The site has evidence which shows the likelihood of inundation in a 1 in 100 year flood. Hence it is not ideal to increase the residential density on this site.
 - The site is within the 20-25 ANEF contour, and additional residential development would need to mediate this
 noise appropriately.









74 Banks Avenue

Pagewood

Depth 35 m Area 9335 sqm

R3



Site Affectations:

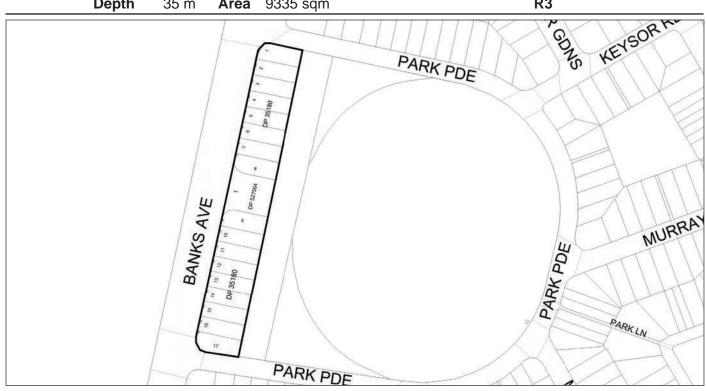
· Anecdotal evidence of flooding

- The site has a long street frontage to Banks Avenue to the west, and a boundary with the oval to the east. This would allow adequate access to and from the site.
 - The site is ideally located for access to amenities at Eastgardens Westfield.
- The site currently accommodates six D.O.H. three storey walk-ups, and at-grade off-street parking. Should redevelopment occur, these residents would need to be relocated.
 - There are no buildings in the immediate vicinity of the site, however the area is largely characterised by single storey detached and semi-detached dwellings. An RFB which achieves the bonus provisions would largely be out of character for the area.
 - As the oval allows the buildings to be seen from Parks Parade, and as such the impact upon the amenity of
 the surrounding area should be noted. A 22m RFB is likely to not only be out of scale and out of character,
 but also potentially cause privacy issues for the residents of the development and patrons of the oval alike.
 - Should redevelopment occur, a similar density and scale to the existing buildings would provide the most appropriate solution considering the neighbouring recreation area.

74 Banks Avenue

Pagewood

9335 sqm Depth 35 m Area R3









68 Beauchamp Road

Hillsdale

Depth 110 m Area 7847 sqm R3



Site Affectations:

- Anecdotal evidence of flooding
- Clause 6.1 of the BBLEP 2013 Class 5 Acid Sulfate Soil

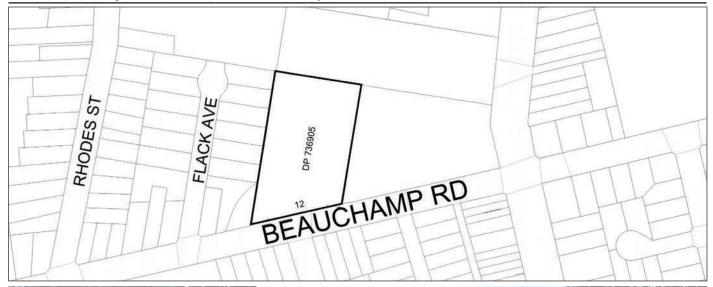
- The site has a large street frontage to Beauchamp Road. This would allow any development adequate access for vehicles.
 - The site is ideally located close to public transport along Bunnerong Road, and Matraville Local Centre
- The site is ideally located adjacent Matraville Public School to the east, and three storey walk-ups to the west. An RFB sits to the north east of the site.
 - A development which achieves the bonus provisions will cause significant overlooking and overshadowing onto the adjacent primary schools open space. This would greatly affect the amenity of the school and raise issues about the safety and amenity of the students. This site is not appropriate for an RFB.
 - A medium density residential solution which adheres to the existing LEP controls of the site would be more
 appropriate and create a more amenable outcome for the site. The site currently accommodates a number
 of D.O.H townhouses.

68 Beauchamp Road

Hillsdale

Depth 110 m Area 7847 sqm

R3













70 Macintosh Street

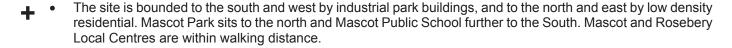
Mascot

Depth 75 m Area 5360 sqm R3



Site Affectations:

- Australian Noise Exposure Forecast 2033 25-30 Contours
- Anecdotal evidence of flooding
- Clause 6.1 of the BBLEP 2013 Class 4 Acid Sulfate Soil



- The site currently accommodates a number of D.O.H townhouses. Should redevelopment occur, these
 residents would need to be relocated.
 - The area is characterised by single storey detached dwellings. An RFB which achieves the bonus provisions would be significantly out of character with the area and streetscape, and would cause significant overlooking and overshadowing of private open spaces of adjacent dwellings.
 - Macintosh Street is a small local street, and would not accommodate a significant increase in traffic due to an RFB development.
 - The site has evidence which shows the likelihood of inundation in a 1 in 100 year flood. Hence it is not ideal to increase the residential density on this site.
 - The site is within the 25-30 ANEF contour, and additional residential development would need to mediate this noise appropriately.

70 Macintosh Street Mascot Depth 75 m Area 5360 sqm R3 FORSTER ST FORSTER ST Selectory's MACINTOSH ST DP 668902

